| Zeitschrift: | Ingénieurs et architectes suisses |
|--------------|--|
| Band: | 116 (1990) |
| Heft: | 18 |
| | |
| Artikel: | Comparison of hydropower utilization and environmental impacts along the Danube downstream of Vienna |
| Autor: | Nachtnebel, H.P. |
| DOI: | https://doi.org/10.5169/seals-77301 |
| | |

Nutzungsbedingungen

Die ETH-Bibliothek ist die Anbieterin der digitalisierten Zeitschriften. Sie besitzt keine Urheberrechte an den Zeitschriften und ist nicht verantwortlich für deren Inhalte. Die Rechte liegen in der Regel bei den Herausgebern beziehungsweise den externen Rechteinhabern. <u>Siehe Rechtliche Hinweise.</u>

Conditions d'utilisation

L'ETH Library est le fournisseur des revues numérisées. Elle ne détient aucun droit d'auteur sur les revues et n'est pas responsable de leur contenu. En règle générale, les droits sont détenus par les éditeurs ou les détenteurs de droits externes. <u>Voir Informations légales.</u>

Terms of use

The ETH Library is the provider of the digitised journals. It does not own any copyrights to the journals and is not responsible for their content. The rights usually lie with the publishers or the external rights holders. <u>See Legal notice.</u>

Download PDF: 23.05.2025

ETH-Bibliothek Zürich, E-Periodica, https://www.e-periodica.ch

COMPARISON OF HYDROPOWER UTILIZATION AND ENVIRONMENTAL IMPACTS ALONG THE DANUBE DOWNSTREAM OF VIENNA

H. P. NACHTNEBEL

Institut für Wasserwirtschaft, Hydrologie und konstruktiven Wasserbau, Universität für Bodenkultur, Gregor Mendel Str.33, A-1180 Vienna, Austria

ABSTRACT Hydropower plays an essential role in the Austrian energy supply. About two thirds of the electric consumption are covered by hydropower generation. The objective of this paper is to analyse a pending conflict between hydropower utilization and environmental concerns along the Austrian section of the Danube downstream of Vienna. In the first step the utilizeable hydropower potential of the respective section and the environmental impacts are assessed. In a subsequent step a framework is elaborated to compare and to trade off economic and environmental objectives. Such a procedure requires preference values and is thus subjected to subjectivity, introduced either by decision makers or by involved parties.

INTRODUCTION

The Danube is nearly completely impounded along its Austrian section (Fig. 1). Nine hydropower schemes from which one is jointly operated by the FRG and Austria generate about 30% of the hydropower energy of Austria. To stress the importance of hydropower in Austria it is worth to note that about 2/3 of the electric energy consumption are covered by hydropower generation. Simultaneously, the runoff river schemes along the Danube serve navigation purposes. The respective recommendations for the dimension of the waterway are summarized in the declaration of the Danube commission.

Only a few free flowing sections of the Danube remained within Austria from which the longest and ecologically most attractive is located downstream of Vienna. In 1984 the hydropower company responsible by law for the utilization of the potential of river Danube submitted a project

(Donaukraft, 1984) to be authorized by the Supreme Water Law authority which is associated to the Austrian Ministery of Agriculture and Forestry. The goal of the proposal was to implement the last hydropower station along the Austrian Danube a few miles upstream of the Austrian-Czechoslovakian border. The proposed scheme was a runoff river type station with similar characteristics like all the Austrian Danube power stations. The negotiation process performed under the Supreme Water Law Authority, acting as a lead agency, resulted in the approval of the project but several improvements Were additionally imposed to protect the environment.

Due to severe concerns raised by eco-activistic groups who received strong support by the public, especially by some news papers, and who finally claimed the project site the clearing works had to be postponed.

Later on the Supreme Administrative Court annuled the water law concession. To resume negotiations the federal government established an Ecological Advisory Board to elaborate proposals for the future management of the respective Danube section. Although this board was composed of environmentalists, engineers and regional planners it worked surprisingly efficient and the members finally recommended that the last unimpounded section from Vienna downstream to Wolfsthal (Fig. 2) should be prevented from any economic utilization. Until now a final decision is pending.

In this paper an attempt is proposed how a rational comparison of conflicting objectives might be achieved. A framework considering economic, ecological and social criteria is elaborated and a methodology for identifying a compromise solution is explained.

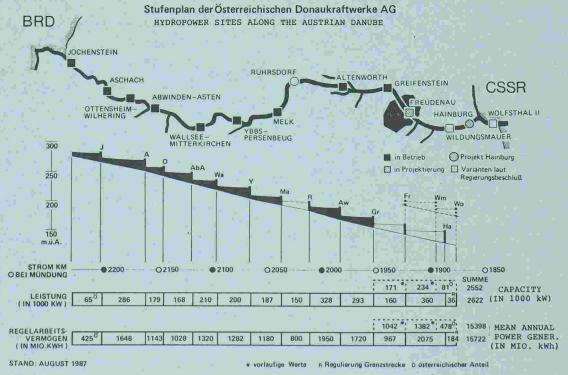


Fig. I Hydropower utilization along the Danube in Austria

XXII^e CONGRÈS AISH

DESCRIPTION OF REGIONAL RESOURCES

Hydropower

The raw energy potential which refers to the complete utilization of the discharge over the full head along the section is given in Table 1.

It is worth to note that in the lowest subsection in the Danube constitutes the border between Austrian and CSFR and thus the hydropower potential has to be properly allocated to both countries.

Floodplain forests

In Austria more than 75% of water bodies typical for flood plain areas are located along the Danube. They cover an area of 1540 ha from which 730 ha are found in and downstream of Vienna (Gepp, 1985 a). The importance of this flood plain area becomes more evident when only surface waters are considered which still exhibit a natural dynamics and which are subjected to frequent flooding.

Preliminary investigations and preparatory planning activities to establish a national park in this region indicate a total area of 230 km² to be protected. The "kernel area" is about 110 km² which should be excluded from any economic utilization. Additionally, 94 km² of riverine zones along the tributary March should be integrated into the planned national park (Schulz, 1986). With respect to biological diversity it is estimated that approximately 12000 spe-

Table 2. - Goals, criteria and units.

| Goals | Subgoals | Criteria | Units |
|-------------------------|--|--|-----------------|
| | | | |
| maximization of | maximize power | annual power output | GWh |
| economical utilization | generation | investment costs | Mrd öS |
| of resources | minimize costs | operation costs | ordinal |
| increase social welfare | increase of employment | | manyears |
| | rate | construction | |
| | increase of recreational opportunities | recreational facilities | ordinal |
| | improved navigation | duration of restricted navigation | days/year |
| | protections of the | risk | ordinal |
| | medicinal spring | | |
| preservation of | preservation of the | losses due to construction | ha |
| the specific ecosystem | flood plain forests | area of initial vegetation | ha |
| in this region | | losses of inundated area | % |
| | | area of flood plain forests | ha |
| | | forest edges | km |
| | | forest galleries | km |
| | preservation of typical | impact on water fowl | ordinal |
| | faunistic populations | impact on other populations | ordinal |
| | | compatibility with national park | ordinal |
| | | requirement | |
| | | ratio of impoundment to | km/km |
| | phometric variability | free flowing section | |
| | of riverbanks | length of remaining riverbanks | km |
| | | length of water-bank line at low flows | km |
| | | length of water-bank line at mean | 516 B. |
| | | discharge | km |
| | | shallows water zones at low flows | ha |
| | | shallows water zones at mean discharge | |
| | | gravel banks at low flows | ha |
| | | gravel banks at mean discharge | ha |
| | | connectivity between main | number |
| | | river and oxbows | |
| | | rate of degradation of the river bed | ordinal |
| | improvement of water | | ordinal |
| | improvement of water quality | saprobic scale | ordinal |
| | preservation of the | change in groundwater quality | ordinal |
| | groundwater system | length of impervious dams | km |
| | Broundwater system | area with changes in the mean groundwater table (>0.5m) | km ² |
| | | area with groundwater | KIII |
| | | | km ² |
| | | area with groundwater | KIII |
| | | dynamics (>1.0m) | km ² |
| | | uynamics (>1.0m) | KIII . |

Ingénieurs et architectes suisses Nº 18 22 août 1990

Table 1. - Raw energy potential downstream of Greifenstein in GWh/a (Donaukraft, 1990).

| Subsection | Stream location (km) | Raw energy potential (GWh) |
|------------------------------------|-------------------------|----------------------------------|
| | | |
| Greifenstein-Vienna (Reichsbrücke) | 1948.9 - 1929.1 | 1281 |
| Vienna (Reichsbrücke)-Hainburg | 129.1 - 1883.9 | 3022 |
| Hainburg-Mouth of river March | 1883.9 - 1880.1 | 311 |
| Mouth of river March-border | 1880.1 - 1872.7 | 524 |
| Greifenstein-Border | 1948.9 - 1872.7 | 5138 |

cies (faunistic and floristic) are abundant in the Austrian flood plain areas (GEPP, 1985 b). In the concluding paper of the Ecological Advisory Board (1985) an estimate of 5000 faunistic species is given for the region. Several of them are enumerated in the list of endangered species.

About 80% of the birds hatching in Austria are native in the flood plain areas. Further, this region is of essential importance in serving as a resting place during the migration of birds.

Oxbowlakes and stagnant shallows waters constitute the spawning grounds for numerous fish species. 57 species (Jungwirth & Rehahn 1986; Schiemer, 1986) are observed in the Danube from which 32 species are abundant. These backwater areas serve also as a spawning ground and habitat for amphibia which require shallow water zones, bank line vegetation and sunny patches. Flood events stimulate their reproduction and subsequently enhance the cyclic migration into the remote back water areas.

Groundwater system

The Danube recharges a groundwatersystem extending on the left bank over $1000 \ \mathrm{km^2}$

On the left bank domestic and agricultural water requirements are covered by groundwater pumping and on the right bank some well are also dependent on the Danube watertable.

IDENTIFICATION OF GOALS

Hydropower

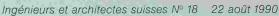
A governmental agreement which was achieved in Pertisau, 1987 underlined once more the importance of hydropower utilization downstream of Vienna but simultaneously asked for planning steps to establish a national park in the flood plain area of Danube and March.

Goals related to power generation and energy management are included in the energy reports issued regularly by the Ministery of Trade, Commerce and Industries. The principles of governmental energy and environmental policies include the following set of guidelines:

- reduction of primary energy consumption
- increased utilization of renewable resources, especially of hydropower
- minimization of environmental impacts related to power generation and consumption.

Navigation

The Danube section from Braila (170 km) to Kehlheim, FRG (2414.7 km) is classified as category IV according to the European waterways standards (Fekete, 1990). This requires for unimpounded sections a minimun depth of 1,85-2,50 m and a width of 40-180 m for navigation. In impounded sections the minimal prescribed depth is 3.5 m. For the respective Austrian stretch of the Danube the recommendations of the Danube commission include a minimum depth of 2,10 m downstream of Vienna to the border of the CSFR and a width of 150 m. During low flow periods several fords with a depth of 2 m and less restrict economical navigation and frequent dredging works are required to maintain the waterway. Thus, it is an important goal to guarantee at least the minimal requirements for navigation throughout the year.



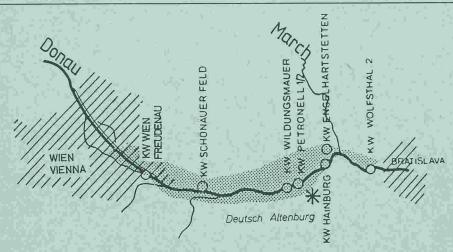


Fig. 2 Alternative plans for hydropower utilization

Drinking Water Supply

XXII^e CONGRÈS AISH

One of the goals of the regional water management is the protection of the extended alluvial aquifers bordering the Danube. This resource partly serves the Viennese drinking water supply and also of some villages in the vicinity of the Danube. In this context the emphasis is also on the protections of a medicinal spring which is supplied from a karstic aquifer closely located to the Danube.

Environmental preservation

In 1978 and 1979 major areas of the flood plain forests were legally protected by the respective provinces. Because of the unique ecological characteristics of this area planning activities were initiated in the last years to delimit a natural preserve worthy of becoming a national park.

Recently, an institutional framework has been elaborated as was declared in an governmental agreement. Obviously, the preservation of the flood plain forests and of the riparian wetlands by establishing a national park constitutes an important objective for this region.

DESCRIPTION OF ALTERNATIVES

A project named hydropower station Freudenau has been elaborated by the Donaukraft (1989 a). This scheme is located in Vienna and its implementation is planned within the next five years. Therefore, in this paper only the stretch downstream is considered and a time horizon of twentyfive years in assumed. Various hydropower alternatives have been elaborated in the last six years (Kaniak, 1986; Donaukraft, 1984, 1989 a,b; Regio, 1989).

The level of elaboration varies among the alternatives from a general plan to a detailed engineering plan. The alternatives are characterized (Table 2) by their location and their capacity. Additionally, every alternative is split into a pure economical alternative and a "soft alternative" including secondary measures for the compensation of hydrological impacts caused by the hydropower scheme.

The status quo is considered by alternative I which itself is split up into two subalternatives. The first excludes any hydropower utilization downstream of Vienna, while (1 a) additionally substitutes the nonutilized hydropower by energy import.

The runoff river schemes upstream of Vienna trap the sediments of the Danube, especially the coarse material. As a consequence degradation downstream the last power station is observed. The mean annual degredation of the river bed has been estimated to 1,5-2,5 cm/a (Kresser, 1984) and measures have to be taken to coop with this process. Several measures including artifical armoring of the river bed and addition of coarse grained bed material to decrease the degradation process were analyzed (Ogris, 1989; Zottl, 1988; Bernhart, 1988). Due to the assumed time horizon none of these measures is considered in this paper.

IDENTIFICATION OF COMPROMISE SOLUTIONS

Based on the analysis in the previous chapters a set of subgoals specifying the general tasks more precisely has been defined. In Table 3 each goal is expressed by a set of criteria and measures (Nachtnebel et al. 1990). The impacts of each alternative are characterized with respect to the full set of criteria and the corresponding measures. (Table 4). For ranking the alternatives weights expressing the importance of a criterion have to be defined and a common scale for a tradeoff among the criteria has to be established. This second part of the procedure is value dependent and is thus subjected to subjectivity. Various methods have been developed to assist in multicriteria and/or multiobjective decision making (Goicoechea et al. 1982; Nachtnebel, 1988). Due to the fact that some of the criteria are expressed in an ordinal scale. The ELECTRE method (Benayoun et al., 1966) has been applied for ranking the alternatives. Without discussing the ELECTRE method in detail it can be summarized that this method is based on a pairwise comparison of alternatives Ai and Ai. A concordance index counts how often - with respect to a certain criterion - A, is better than A and expresses the preference by the respective sum of weights. A discordance i)dex considers how strong the assumption A_i better than Aj is violated with respect to a certain criterion. Obviously, an alternative should exhibite a high concordance index and a low discordance index to be among the prefered alternatives.

It is evident that the ranking process is dependent on the weights. Assuming equal weights for the three main objectives the alternatives 1, 2 and 3 are dominated by 4, 5 and 6. Further, alternative 5a achieves the best compromise among the objectives. Even in case of increasing the weight for the ecological objective alternative 5a remains among the best until it is finally dominated by alternative la. This holds only if weights greater 0.7 are assigned to the ecological objective and less than 0.3 for the social and the economic objectives. A sensitivity analysis was additionally performed to consider the uncertainty inherent in the figures given in Table 4. It can be summarized that the dominance of the alternatives 5 and 4 is stable within a broad variation of the outcomes of the alternatives.

SUMMARY AND CONCLUSIONS

Several alternatives for utilizing the hydropower potential of the Danube downstream of Vienna have been elaborated. Due to ecological objections no decision has been taken until now. In this paper a methodology has presented to assist in decision making. In the first step a pure impact assessment was performed within an extended framework considering economic, ecological and social tasks. A set of 33 criteria characterized quantitatively – as far as possible – the outcome of each alternative with respect to the goals and the corresponding subgoals.

In a subsequent step aspiration levels and weights were assigned to each criterion to achieve a tradeoff among the objectives. A compromise solution including two hydro-

Table 3. - List of hydropower alternatives.

| No of Alternative | 2 Hainburg | 3 Schönauer Feld Petronell 1 Wolfsthal 2 | 4 Petronell 2 Wolfsthal 2 | 5 Wildungs- mauer Wolfsthal 2 | 6 Engelh. stetten |
|--------------------------------------|---------------|---|---------------------------------|--|-------------------------|
| Location (km) | 1883 | 1906 1890 1873 | 1890 1873 | 1892.5 1873 | 1883.0 |
| No of power stations Installed | - 11. · · | 3 | 2 | 2 | 1 |
| capacity (MW) Annual power | 360 | 247 | 327 | 327 | 352 |
| generation (GWh) Investment costs | 2075 | 1700 | 1990 | 1920 | 2035 |
| (Mrd.öS) | 11.4 | 24.9 | 15.9 | 15.6 | 12.2 |

Table 4. - Alternatives versus criteria array.

| | | | | | _ | | | | | | | 100 | | | 1 | | |
|-----------------------|---------------------|-------|-------|-------|-------|-------|-------|-------|-------|-------|-------|-------|-------|--------|-------|-------|-------|
| Criteria | Unit | 1, | 1a | 2 | 2a | 3 | За | 4 | 4a | 5 | 5a | 6 | 6a | Weigth | Scale | Best | Worst |
| power generation | GWh | 0 | 2075 | 2075 | 2075 | 1700 | 1700 | 1990 | 1990 | 1791 | 1791 | 2075 | 2075 | 20 | 20 | 2075 | 0 |
| investment costs | Mrd ÖS | 0.1 | 22.3 | 11.4 | 12.0 | 24.9 | 26.1 | 15,9 | 16.7 | 15.6 | 16.4 | 12.2 | 12.8 | 20.0 | 20.0 | 0.1 | 26.1 |
| operation costs | ordinal | 2.0 | 2.0 | 3.0 | 3.0 | 5.0 | 5.0 | 5.0 | 5.0 | 5.0 | 5.0 | 3.0 | 3.0 | 6.0 | 5.0 | 1.0 | 5.0 |
| employment | manyears | 0.5 | 0.5 | 17.1 | 18.0 | 37.5 | 39.2 | 23.9 | 25.1 | 23.4 | 24.6 | 18.3 | 19.2 | 15.0 | 15.0 | 39.2 | 0.5 |
| longterm employment | number | 30.0 | 30.0 | 70.0 | 70.0 | 210.0 | 210.0 | 140.0 | 140.0 | 140.0 | 140.0 | 70.0 | 70.0 | 10.0 | 10.0 | 210.0 | 30.0 |
| recreation | ordinal | 1.0 | 1.0 | 4.0 | 4.0 | 3.0 | 3.0 | 4.0 | 4.0 | 4.0 | 4.0 | 4.0 | 4.0 | 12.0 | 10.0 | 1.0 | 5.0 |
| navigation | days | 111.0 | 111.0 | 116.0 | 116.0 | 11.0 | 11.0 | 11.0 | 11.0 | 11.0 | 11.0 | 116.0 | 116.0 | 12.0 | 15.0 | 11.0 | 116.0 |
| medicinal springs | ordinal | 2.0 | 2.0 | 3.0 | 3.0 | 1.0 | 1.0 | 1.0 | 1.0 | 1.0 | 1.0 | 3.0 | 3.0 | 5.0 | 5.0 | 1.0 | 5.0 |
| area of constr.site | ha | 0.0 | 0.0 | 740.0 | 740.0 | 660.0 | 660.0 | 655.0 | 655.0 | 465.0 | 465.0 | 496.0 | 496.0 | 3.0 | 10.0 | 0.0 | 740.0 |
| initial vegetation | ha | 18.2 | 18.2 | 0.8 | 0.8 | 7.1 | 7.1 | 1.4 | 1.4 | 3.1 | 3.1 | 1.1 | 1.1 | 4.0 | 15.0 | 18.2 | 1.1 |
| losses inundated area | a % | 0.0 | 0.0 | 86.4 | 86.4 | 25.0 | 25.0 | 62.0 | 62.0 | 52.0 | 52.0 | 87.8 | 87.8 | 10.0 | 20.0 | 0.0 | 87.8 |
| floodplain forest | ha | 120.2 | 120.2 | 18.3 | 18.3 | 55.0 | 55.0 | 32.5 | 32.5 | 38.9 | 38.9 | 24.0 | 24.0 | 1.0 | 10.0 | 120.2 | 18.3 |
| forest edges | km | 33.8 | 33.8 | 2.9 | 2.9 | 1.6 | 1.6 | 12.1 | 12.1 | 19.0 | 19.0 | 3.4 | 3.4 | 1.0 | 10.0 | 33.8 | 2.9 |
| forest galleries | km | 16.0 | 16.0 | 5.9 | 0.6 | 8.7 | 8.7 | 7.6 | 7.6 | 10.3 | 10.3 | 6.4 | 6.4 | 1.0 | 10.0 | 16.0 | 5.9 |
| water fowl | ordinal | 4.0 | 4.0 | 4.0 | 4.0 | 2.0 | 2,0 | 2.0 | 2.0 | 2.0 | 2.0 | 4.0 | 4.0 | 2.0 | 10.0 | 1.0 | 5.0 |
| faunistic pop. | ordinal | 1.0 | 1.0 | 5.0 | 5.0 | 3.0 | 3.0 | 4.0 | 4.0 | 4.0 | 4.0 | 5.0 | 5.0 | 16.0 | 15.0 | 1.0 | 5.0 |
| compatibility n.park | ordinal | 1.0 | 1.0 | 5.0 | 5.0 | 3.0 | 3.0 | 4.0 | 4.0 | 4.0 | 4.0 | 5.0 | 5.0 | 6.0 | 15.0 | 1.0 | . 5.0 |
| river impoundment | * | 1.0 | 1.0 | 0.3 | 0.3 | 0.2 | 0.2 | 0.1 | 0.1 | 0.2 | 0.2 | 0.3 | 0.3 | 8.0 | 15.0 | 1.0 | 0.1 |
| original banks | km | 96.0 | 96.0 | 23.0 | 23.0 | 36.5 | 36.5 | 35.5 | 25.5 | 40.1 | 40.1 | 23.0 | 23.0 | 3.0 | 10.0 | 96.0 | 23.0 |
| bank line (1) | km | 113.8 | 113.8 | 83.7 | 83.7 | 81.6 | 81.6 | 82.7 | 82.7 | 85.0 | 85.0 | 83.7 | 83.7 | 1.0 | 10.0 | 113.8 | 81.6 |
| bank line (2) | km | 100.0 | 100.0 | 83.7 | 83.7 | 81.6 | 81.6 | 82.7 | 82.7 | 85.0 | 85.0 | 83.7 | 83.7 | 1.0 | 10.0 | 100.0 | 81.6 |
| shallow water (1) | ha | 165.5 | 165.5 | 57.8 | 57.8 | 47.0 | 47.0 | 39.8 | 39.8 | 48.6 | 48.6 | 57.8 | 57.8 | 3.0 | 10.0 | 165.5 | 39.8 |
| shallow water (2) | ha | 166.2 | 166.2 | 52.5 | 52.5 | 47.0 | 47.0 | 39.8 | 39.8 | 48.6 | 48.6 | 52.5 | 52.5 | 3.0 | 10.0 | 166.2 | 39.8 |
| gravel zones (1) | ha | 168.1 | 168.1 | 1.4 | 1.4 | 0.0 | 0.0 | 0.0 | 0.0 | 12.9 | 12.9 | 1.4 | 1.4 | 2.0 | 10.0 | 168.1 | 0.0 |
| gravel zones (2) | ha | 6.8 | 6.8 | 0.0 | 0.0 | 0.0 | 0.0 | 0.0 | 0.0 | 2.1 | 2.1 | 0.0 | 0.0 | 1.0 | 10.0 | 6.8 | 0.0 |
| connectivity | number | 42.0 | 42.0 | 11.0 | 11.0 | 25.0 | 25.0 | 20.0 | 20.0 | 23.0 | 23.0 | 12.0 | 12.0 | 4.0 | 10.0 | 42.0 | 11.0 |
| degradation | ordinal | 5.0 | 5.0 | 2.0 | 2.0 | 3.0 | 3.0 | 2.0 | 2.0 | 2.0 | 2.0 | 2.0 | 2.0 | 7.0 | 10.0 | 1.0 | 5.0 |
| surface w. qualitiy | ordinal | 2.0 | 2.0 | 2.0 | 2.0 | 2.0 | 2.0 | 2.0 | 2.0 | 2.0 | 2.0 | 2.0 | 2.0 | 4.0 | 15.0 | 1.0 | 5.0 |
| gw.water quality | ordinal | 2.0 | .2.0 | 5.0 | 4.0 | 3.0 | 2.0 | 4.0 | 3.0 | 3.0 | 2.0 | 5.0 | 4.0 | 2.0 | 10.0 | 1.0 | 5.0 |
| impervious dams | km | 0.0 | 0.0 | 57.8 | 58.8 | 15.5 | 15.5 | 42.5 | 42.5 | 31.5 | 31.5 | 57.8 | 57.8 | 4.0 | 15.0 | 0.0 | 57.8 |
| change in mean gw.lev | /el km ² | 65.5 | 65.5 | 68.3 | 6.3 | 69.5 | 29.7 | 67.3 | 23.5 | 61.9 | 20.8 | 68.3 | 6.3 | 4.0 | 15.0 | 6.3 | 69.5 |
| area gw.dynamics (<1. | .0) km ² | 51.8 | 51.8 | 4.1 | 4.1 | 14.3 | 10.1 | 12.4 | 9.2 | 12.4 | 9.2 | 4.1 | 4.1 | 4.0 | 15.0 | 51.8 | 4.1 |
| area gw.dynamics (>1. | .0) km ² | 35.9 | 35.9 | 4.1 | 4.1 | 8.0 | 8.5 | 8.7 | 7.4 | 8.7 | 7.4 | 4.1 | 4.1 | 5.0 | 15.0 | 35.9 | 4.1 |

(1) at low flows, (2) at mean discharge

power scheme downstream of Vienna was identified. This solution exhibited its preference within a broad variation of the weights. In case of a pronounced preference of the ecological objective the alternative without any hydropower utilization became dominant. However, the evaluation procedure, performed in the second step is subjected to subjectivity inherent in any preference structure.

The proposed methodology provides a tool to trade off differently expressed criteria, to aggregate the measures of efficiency and finally to rank the alternatives. Subsequently, a sensitivity analysis was applied with respect to preference values or judgements for each criterion.

REFERENCES

Benayoun, R., Roy, B. & Süssmann, B. (1966) ELECTRE, Une Methode pour Guide de Choix en Presence des Points de Vue Multiple. Sema (Metra International), Direction Scientifique, Note de Traivail, No. 49. Paris, France.

Bernhart, H. H. (1988) Sohleintiefung unterhalb von Staustufen und mögliche Schutzmassnahmen. In: *Perpektiven*, Magazin für Stadtgestaltung und Lebensqualität. Der *Aufbau*, Heft 9/10, p. 37-41. Compress Verlag. Wien, Österreich.

Donaukraft (1984) Donaukraftwerk Hainburg, Einreichungsprojekt, Technischer Bericht, Donaukraftwerke AG, Wien, Österreich.

Donaukraft (1989, a) Donaukraftwerk Freudenau, Einreichungsprojekt, Technischer Bericht. November 1989. Donaukraftwerke AG, Wien, Österreich. Donaukraft (1989, b) Donauausbau östlich

von Wien, Schlußbericht im März 1989.

(ed. by Österr. Donaukraftwerke AG) Wien, Österreich.

Donaukraft (1990) Angaben zum Rohenergiepotential der Donau östlich von Greifenstein, Private Mitteilungen. Öster. Donaukraftwerke AG, Wien, Österreich. Ecological Advisory Board (Ökologiekommission der Bundesregierung) (1985) Schlussbericht Arbeitskreis Donaugestaltung, Arbeitskreis Nationalpark Donau-March-Thaya. Bundesministerium für Umwelt, Jugend und Familie, 1030 Wien, Österreich.

Fekete, G. (1990) Die Donau im Rahmen der europäischen Schiffahrt. In: *Schiffahrt und Strom*, 36. Jg., Heft 4, S. 6-10, Wien, Österreich.

Gepp, J. (1985) Das Tierleben an und in Auengewässern. In: Auengewässer als Ökozellen, *Grüne Reihe*, Bd. 4, (ed. Bundesministerium für Umwelt, Jugend und Familie) 1030 Wien, Österreich.

Gepp, J. (1985) Die Auengewässer Österreichs, Bestandsanalyse einer minimierten Vielfalt. In: Auengewässer als Ökozellen, *Grüne Reihe*, Bd. 4, (ed. BMfGU) 1030 Wien, Österreich.

Goicoechea, A., Hansen, D.R. & Duckstein, L. (1982) Multiobiective Decision Analysis with Engineering and Business Applications, J. Wiley & Sons, N.Y.

Jungwirth, M. & Rehahn, T. (1986) Untersuchungen über die limnologischen und fischereibiologischen Verhältnisse im Stauwurzelbereich des kunftigen Kraftwerkes Wien. Inst. f. Hydrobiologie, Fischereiwirtschaft und Aquakultur, Univ. f.Bodenkultur, 1180 Wien, Österreich. Kaniak, J. (1986) Mögliche Varianten für die Gestaltung und energiewirtschaftliche Nutzung der Donau östlich von Greifen-

Nutzung der Donau östlich von Greifenstein. Gutachten im Auftrag des BMfHGI, Wien, Österreich. Kresser, W. (1984) Eintiefungstendenzen der Donau im Bereich von Greifenstein bis zur Staatsgrenze. Gutachten im Auftrag des Bundesministeriums für Landund Forstwirtschaft, Wien, Österreich.

Nachtnebel, H. P. (1988) Wasserwirtschaftliche Planung bei mehrfacher Zielsetzung, *Wr. Mitteilungen*, Bd. 78, Univ.f.Bodenkultur, Wien, Österreich.

Nachtnebel, H. P., Aigner R. & Ortmann, M. (1989) Anwendung von Mehrzielentscheidungsverfahren am Fallbeispiel Donauraum östlich von Wien. *Der öffentliche Sektor*, (ed. Matzner, H.) Institut für Finanzwissenschaft und Infrastruktur der TU Wien), 15 Jhg. Heft 2, S. 116-132, 1040 Wien, Österreich.

Ogris, H. (1989) Modellversuche zur Stabilisierung der Donausohle, In: Perpektiven, Magazin für Stadtgestaltung und Lebensqualität. Der Aufbau, Heft Dezember 89, S. 50-55, Compress Verlag. Wien, Österreich.

Regio (1988) Machbarkeitsstudie Donaukraftwerk Engelhartstetten. NÖ Gesellschaft für Regionalforschung und Regionalplanung, 2344 Maria Enzersdorf, NÖ, Österreich.

Schiemer, F. (1986) Fischereiliche Bestandsaufnahme im Bereich des Unterwassers der geplanten Staustufe Wien, Studie im Auftrag der Stadt Wien, Inst.f.Limnologie, Univ. Wien, 1090 Wien, Österreich.

Schulz, H. (1986) Donauausbau und Nationalpark. Der Aufbau, Heft 2, S. 86-101. Compress Verlag, Wien, Österreich.

Zottl, H. (1988) Staustufe Wien-Freudenau, Geschiebetransport und Sohleintiefung der Donau. In: *Perspektiven*, Magazin für Stadtgestaltung und Lebensqualität. *Der Aufbau*, Heft 9/10, p. 46-51, Compress Verlag, Wien, Österreich.